Summary & comments: Mr F Neale

- 1.1. Mr F Neale [4], reports walking and jogging for pleasure by using the Route from point A to point B on map (Appendix 6.7.6) for a period from August 1997 to 2013. Although this covers 16 years, only four months are relevant for the 1977 to 1997 period.
 - (i) During this period he has lived in the area and always believed that he had a right to use it believing the status of the Route to be footpath, bridleway or restricted byway. He adds that he had seen footpath signs erected by the Council.
 - (ii) He states that the Routes are clearly defined tracks that were about "15ft wide at its narrowest" and has always run over the same alignment which he used a least 2 to 3 times a week.
 - (iii) He reports that he has kept to the Route and has never encountered gates, locked gates or stiles across it.
 - (iv) He recalls a sign at the junction with the county unclassified road, point A, and does not remember any other notice or signs on or near the way.

Comments

- (v) Mr F Neale states that he used the Route and marks on the map in blue between points A and B. This does not represent all the Routes being claimed. Mr F Neale's evidence only covers the Route between points A and B.
- (vi) This evidence form has conflicts between the description of the Route and his map. The description of the Route "From point A to point B on map (C1-5) [should be county unclassified road C51-9[CAMS381/C51-4] FP's 318/122, 111 and 14". The blue line marked on his map does not join FPs 318/122, 111 and 14 that commence at point D on the draft plan (Fig. 1.3).
- (vii) Furthermore, the Forestry Commission submitted a section 31(6) Deposit of Statement and plan for the area on the 8th August 1997 and later the Statutory Declaration on the 16th September 1997. Therefore Mr F Neale's evidence is further reduced to at least a month due to the Statutory Declaration being submitted in August/September 1997.
- (viii) For these reasons Mr F Neale's evidence does not give substantial proof of use.



1 7 DEC 2013



PUBLIC RIGHTS OF WAY EVIDENCE FORM

The following questions should be answered as fully as possible and the form returned to the Corporate Director – Environment, FAO Public Rights of Way Definitive Map Officer, Monmouthshire County Council, County Hall, Cwmbran, NP44 2XH, together with a plan showing the alleged public path clearly marked.

	IMPORTANT If your use of the way is especially relevant to the claim an Officer f Monmouthshire County Council will contact you in order to take a n detailed statement from you.	fro moi	
-	WARNING	Name and Address of the Owner, where the Owner, which is	
Please take the time to answer the questions carefully and in full. If it becomes appar a witness has kept back any information, the value of that witness's evidence requestioned. This may cause the witness's case to fail. Incomplete evidence can result holding of unnecessary public inquiries and the waste of your public money.			
H	SECTION A: GENERAL		
	1. Full Name:	Man.	
	Address:	-	
		_	
	Tel No: Date of Birth:_	-	
	-	_	
1	SECTION B: DETAILS OF THE ROUTE		
1			
1	2 DESCRIBE ROUTE OF WAY:		
	From POINT A TO POINT B ON MAP (C1-5)		
	P.3 381/122 , 1112 14		
	believe status of route is (* please delete where appropriate)*Footpath/ *Bridleway/ *Byway open II traffic/ *Restricted Byway Suc Is shown on the attached plan marked in state between the Points	rto	
	PLEASE BE AS PRECISE AS POSSIBLE		
3.		he	

01-13 FN 1066



monnouthshire
(b) Where you were going (to and from)?
T. T. T. T. T. T. C.
TO TINSERN & TO TRELLECU GRANGE
(c) During which years did you use the way?
FROM AUGAST 1997
(d) How many times a year? Please be as precise as you can. Was it seasonal? (If different use at different periods, please give approximate dates of various use.)
AT LENGT 2 OR 3 TIMES A WEEK,
(e) By what means (i.e. foot, horse, pedal cycle, cart, motor cycle, motor vehicle)
(f) Is the way, or was it, a short cut for you? If so why?
NO A DIRECT ROLLE TO THE ABOVE PLACES
4. (a) When using the
 (a) When using the path where did you live? If different places for different periods please give dates – in years.
(16 YEARS)
4. (b) If you rode a horse
(i) where did you stable/keep it and ride it from? Please give dates in years.
(ii) At what time of the day was it your custom to ride? Please be as precise as
N/A
5. If you were riding to
in you were riding, did you ever use the way with the hunt?
NA
6. (a) When using it did was to it
6. (a) When using it, did you believe you had a right to do so?
ABSOLUTELY (b) What made you think
(b) What made you think you had a right?
FOOTPATH SIGNS ENECTED BY THE COUNCIL
7. Have you ever have:
7. Have you ever been given permission (whether or not you actually asked for it) to use the way? If so by whom and to do what?
No ,
01-13 511 5 00

01-13 FN 2076



8. When you used it, was there always a clearly defined track or path which could be followed by a stranger? ABSOKUTEKY AT LENST IS FOOT WINE AT HIS NARKANNEST 9. Has the way always run over the same route? YES/NO If it has altered, give details and dates. Please mark any changes, which you experienced on the plan. N/A 10. Did you keep to the path claimed or wander freely between start and finish? YES 11. To your knowledge have there ever been any gates or stiles on the way? If so where were they and when did you see them? Please mark them on the plan N/A 12. If gates, were any ever locked? If so, say where and when, and by whom? Please mark them on the plan. N/A 13. Do you remember any direction or finger posts on or near the way? If so, where and when and what did they say? Please mark them on the plan. YES SEE HAND 14. Do you remember any other notices or signs on or near the way? If so what did they say? Where and when did you see them? Please mark the plan to show location of any signs. No 15 If you have ever been an owner or tenant of land crossed by the way or a worker for him or her, please give names and dates. If not, write "NO". 16 If you were a tenant or employee, did you receive any instructions as to the use of the way by the public? If so, what were they? N/A 17. If you were an owner or tenant, did you receive any instructions as to the use of the way? N/A	-	
9. Has the way always run over the same route? YES/No If it has altered, give details and dates. Please mark any changes, which you experienced on the plan. N/A 10. Did you keep to the path claimed or wander freely between start and finish? YES 11. To your knowledge have there ever been any gates or stiles on the way? If so where were they and when did you see them? Please mark them on the plan N/A 12. If gates, were any ever locked? If so, say where and when, and by whom? Please mark them on the plan. N/A 13. Do you remember any direction or finger posts on or near the way? If so, where and when and what did they say? Please mark them on the plan. YES - SEE PLEAN 14. Do you remember any other notices or signs on or near the way? If so what did they say? Where and when did you see them? Please mark the plan to show location of any signs. No 15 If you have ever been an owner or tenant of land crossed by the way or a worker for him or her, please give names and dates. If not, write "NO". No 16 If you were a tenant or employee, did you receive any instructions as to the use of the way by the public? If so, what were they? N/A 17. If you were an owner or tenant, did you recognise that the way was a public right of way?	8.	followed by a stranger?
9. Has the way always run over the same route? YES/No If it has altered, give details and dates. Please mark any changes, which you experienced on the plan. N/A 10. Did you keep to the path claimed or wander freely between start and finish? YES 11. To your knowledge have there ever been any gates or stiles on the way? If so where were they and when did you see them? Please mark them on the plan N/A 12. If gates, were any ever locked? If so, say where and when, and by whom? Please mark them on the plan. N/A 13. Do you remember any direction or finger posts on or near the way? If so, where and when and what did they say? Please mark them on the plan. YES - SEE PLEAN 14. Do you remember any other notices or signs on or near the way? If so what did they say? Where and when did you see them? Please mark the plan to show location of any signs. No 15 If you have ever been an owner or tenant of land crossed by the way or a worker for him or her, please give names and dates. If not, write "NO". No 16 If you were a tenant or employee, did you receive any instructions as to the use of the way by the public? If so, what were they? N/A 17. If you were an owner or tenant, did you recognise that the way was a public right of way?		ABSOLUTELY AT LEAST 15 FOOT WIDE AT HIS
If it has altered, give details and dates. Please mark any changes, which you experienced on the plan. **NA** 10. Did you keep to the path claimed or wander freely between start and finish? **TES** 11. To your knowledge have there ever been any gates or stiles on the way? If so where were they and when did you see them? Please mark them on the plan. **NOWE** 12. If gates, were any ever locked? If so, say where and when, and by whom? Please mark them on the plan. **NOWE** 13. Do you remember any direction or finger posts on or near the way? If so, where and when and what did they say? Please mark them on the plan. **YES** SEE PLAN** 14. Do you remember any other notices or signs on or near the way? If so what did they say? Where and when did you see them? Please mark the plan to show location of any signs. **NOWE** 15. If you have ever been an owner or tenant of land crossed by the way or a worker for him or her, please give names and dates. If not, write "NO". **NOWE** 16. If you were a tenant or employee, did you receive any instructions as to the use of the way by the public? If so, what were they? **NA** 17. If you were an owner or tenant, did you recognise that the way was a public right of way?		NARROWEST
10. Did you keep to the path claimed or wander freely between start and finish? **ES** 11. To your knowledge have there ever been any gates or stiles on the way? If so where were they and when did you see them? **Please mark them on the plan** **Now** 12. If gates, were any ever locked? If so, say where and when, and by whom? **Please mark them on the plan** **Now** 13. Do you remember any direction or finger posts on or near the way? If so, where and when and what did they say? **Please mark them on the plan** **YES** **Do you remember any other notices or signs on or near the way? If so what did they say? Where and when did you see them? **Please mark the plan to show location of any signs.* **No** 15. If you have ever been an owner or tenant of land crossed by the way or a worker for him or her, please give names and dates. If not, write "NO". **No** 16. If you were a tenant or employee, did you receive any instructions as to the use of the way by the public? If so, what were they? **No** 17. If you were an owner or tenant, did you recognise that the way was a public right of way?	9.	If it has altered, give details and dates. Please mark any changes, which you
11. To your knowledge have there ever been any gates or stiles on the way? If so where were they and when did you see them? Please mark them on the plan NONE 12. If gates, were any ever locked? If so, say where and when, and by whom? Please mark them on the plan. N/A 13. Do you remember any direction or finger posts on or near the way? If so, where and when and what did they say? Please mark them on the plan. YES . SEE RANK 14. Do you remember any other notices or signs on or near the way? If so what did they say? Where and when did you see them? Please mark the plan to show location of any signs. No 15 If you have ever been an owner or tenant of land crossed by the way or a worker for him or her, please give names and dates. If not, write "NO". No 16 If you were a tenant or employee, did you receive any instructions as to the use of the way by the public? If so, what were they? N/A 17. If you were an owner or tenant, did you recognise that the way was a public right of way?		N/A
12. If gates, were any ever locked? If so, say where and when, and by whom? Please mark them on the plan. 13. Do you remember any direction or finger posts on or near the way? If so, where and when and what did they say? Please mark them on the plan. 14. Do you remember any other notices or signs on or near the way? If so what did they say? Where and when did you see them? Please mark the plan to show location of any signs. 15 If you have ever been an owner or tenant of land crossed by the way or a worker for him or her, please give names and dates. If not, write "NO". 16 If you were a tenant or employee, did you receive any instructions as to the use of the way by the public? If so, what were they? 17. If you were an owner or tenant, did you recognise that the way was a public right of way?	10.	
13. Do you remember any direction or finger posts on or near the way? If so, where and when and what did they say? Please mark them on the plan. 14. Do you remember any other notices or signs on or near the way? If so what did they say? Where and when did you see them? Please mark the plan to show location of any signs. No 15 If you have ever been an owner or tenant of land crossed by the way or a worker for him or her, please give names and dates. If not, write "NO". No 16 If you were a tenant or employee, did you receive any instructions as to the use of the way by the public? If so, what were they? NA 17. If you were an owner or tenant, did you recognise that the way was a public right of way?	11.	were they and when did you see them? Please mark them on the plan
when and what did they say? Please mark them on the plan. 14. Do you remember any other notices or signs on or near the way? If so what did they say? Where and when did you see them? Please mark the plan to show location of any signs. No 15 If you have ever been an owner or tenant of land crossed by the way or a worker for him or her, please give names and dates. If not, write "NO". 16 If you were a tenant or employee, did you receive any instructions as to the use of the way by the public? If so, what were they? N/A 17. If you were an owner or tenant, did you recognise that the way was a public right of way?	12.	Please mark them on the plan.
say? Where and when did you see them? Please mark the plan to show location of any signs. If you have ever been an owner or tenant of land crossed by the way or a worker for him or her, please give names and dates. If not, write "No". If you were a tenant or employee, did you receive any instructions as to the use of the way by the public? If so, what were they? N/A 17. If you were an owner or tenant, did you recognise that the way was a public right of way?	13.	when and what did they say? Please mark them on the plan.
If you were a tenant or employee, did you receive any instructions as to the use of the way by the public? If so, what were they? 17. If you were an owner or tenant, did you recognise that the way was a public right of way?	14.	say? Where and when did you see them? Please mark the plan to show location of any signs.
way by the public? If so, what were they? N/A 17. If you were an owner or tenant, did you recognise that the way was a public right of way?		him or her, please give names and dates. If not, write "NO".
way?	16	way by the public? If so, what were they?
	17.	way?

OL13 FN 3076



18. Was a close relative of yours (e.g. spouse or parent) working for a tenant or landowner fronting the way?
19. Did you ever encounter any obstructions not already described (in 12 above)?
20. Have you ever been stopped or turned back or do you know if this has happened to anyone else?
If so, please say, how, where and when this was, and by whom.
STONES WITHIN THE LAST MONTH
21. Have you seen other people using the way in the same manner as yourself? Where they your companions? If so, how many were there and when was it? Please give what details you can. THIS IS A REQUEER ROWE TOR PEOPLE LIVING IN THE HOMES OF WHITELYE TO EXERCISE THEIR POGS AND TO WALK
22. If you were riding or walking have you ever seen anyone driving motor or horse drawn vehicles? If so, what did you see and how often?
23. If you ever did so, when did you last drive, or were a passenger in, a vehicle that wenthrough the way? What type of vehicle was it?
24. Did you recognise any people using the way as being owners or tenants of land next to the way? If so, who?
25. If you have ceased using the way, please say why. It is Nor Possine To Use A It is Buckery

01-13 FN 40F6



If you wish to give any further particulars, please do so here, or continue on a

separate sheet.
I AM LEAN TO BELIEVE THAT MR TALBOT
OF MOOR FARM HAS RECENTLY DECIDED WE
NOW OWNS THE LAND AND HAS DECEMENTO
RESTRICT ACCESS.

- 27. Did someone write down your answers on this form for you? If so, please give his/her name and address..
- 28. IMPORTANT! Strike out words to answer this.

<u>I am/ am-net</u> willing to attend a hearing or public inquiry to stand by what I have written and to answer questions there if this should be necessary

SECTION C: IMPORTANT DECLARATION

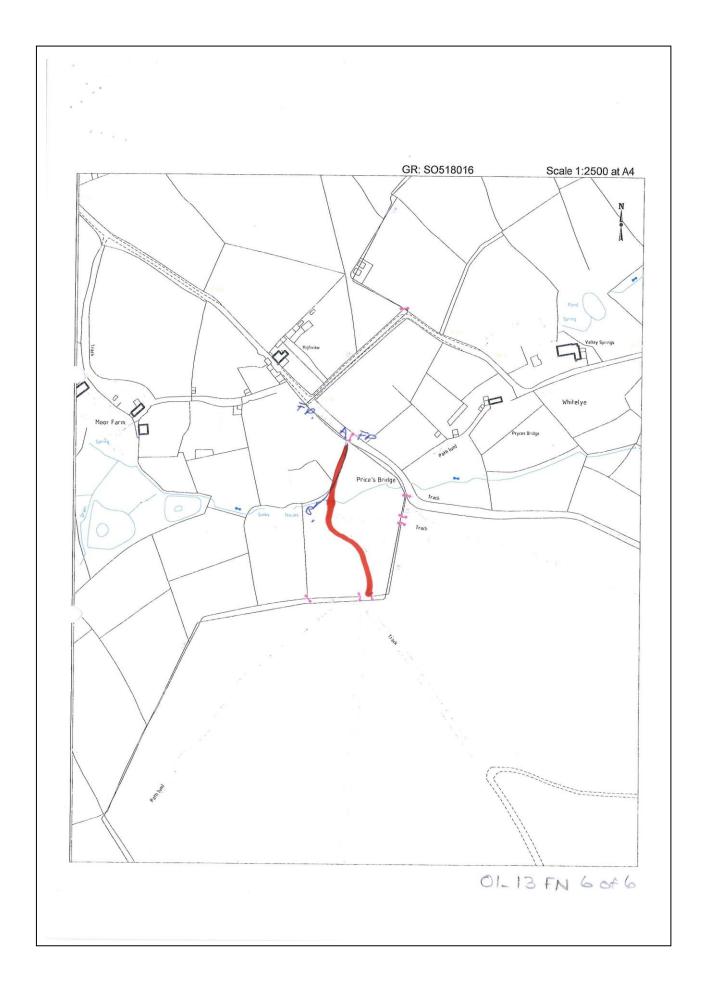
Please note: As this form is supporting evidence to a modification application it will become a public document when submitted to the Council and will be open to the public, including the owners of the way.

I hereby certify that to the best of my knowledge and belief the facts that I have stated are true.

Signed:

01-13 FN 50f 6

Date: /3///20/3



01_13MOD_PB: User Evidence Form - FN (4) (pg 6 of 6) Appendix 6.7.6

Summary & comments Mr & Mrs Koek van Lieshout

- 1.2. Mr & Mrs Koek van Lieshout [5 & 6], report walking dogs, and cycling for pleasure and for also visiting neighbours by using the Route from the county unclassified road C51-9 [CAMS 381/51-4] to existing footpaths 122, 111 & 14 Tintern (A-B-C-D) for a period from 1997 to 2013. Although this covers 17 years, only 6 months are relevant for the 1977 to 1997 period.
 - (i) During this period they have lived in the area and always believed that they had a right to use all the Routes. Mr Koek van Lieshout believes the status of the Route to be a footpath/bridleway while Mrs Koek van Lieshout believes the status of the Route to be a footpath even though she witnessed horse riders using it several times.
 - (ii) Mr W Koek van Lieshout has used the Route four times a week while Mrs L Koek van Lieshout has use the Route five times a week. They both report seeing signposts for footpath and bridleway that made them believe that they had the right to use the Routes and therefore no permission was needed.
 - (iii) Mr W Koek van Lieshout reports wandering freely while Mrs Koek van Lieshout states that she kept to the path. They both report seeing footpath and bridleway signs but do not remember any other notice or signs on or near the way.
 - (iv) They both report walking the Route with each other, friends and family when on holiday. Mrs Koek van Lieshout reports seeing ramblers about 4 times a week and horse riders on several occasions.

Comments

(v) Mr and Mrs Koek van Leishout's evidence is based on: their walking; his cycling; her observation of horse riders and their reference to footpath/bridleway signs. Therefore, their evidence supports public bridleway and footpath rights.





PUBLIC RIGHTS OF WAY EVIDENCE FORM

The following questions should be answered as fully as possible and the form returned to the Corporate Director - Environment, FAO Public Rights of Way Definitive Map Officer, Monmouthshire County Council, County Hall, Cwmbran, NP44 2XH, together with a plan showing the alleged public path clearly marked.

IMPORTANT

If your use of the way is especially relevant to the claim an Officer from

Monmouthshire County Council will contact you in order to take a more detailed statement from you.
WARNING
Please take the time to answer the questions carefully and in full. If it becomes apparent that a witness has kept back any information, the value of that witness's evidence may be questioned. This may cause the witness's case to fail. Incomplete evidence can result in the holding of unnecessary public inquiries and the waste of your public money.
SECTION A: GENERAL
1. Full Name:
Address:
Tel No:
Date of Birth:
SECTION B: DETAILS OF THE ROUTE
2 DESCRIBE ROUTE OF WAY:
From <u>C</u> 51-4
To factpath 381/122, 1112 14.
I believe status of route is (* please delete where appropriate)*Footpath/ *Bridleway/ *Byway open to all traffic/ *Restricted Byway As shown on the attached plan marked in red between the Points
PLEASE BE AS PRECISE AS POSSIBLE
 Have you used the above way? YES / NO If you have used only part of the way, would you mark the part which you used on the plan. (a) For what purpose? (e.g. pleasure, to school/work)

Pleasure trisiting neights. walking the dogs, cycling

OILIB WK 10f6



		momouthshire courty, courcil sir fynny
		(b) Where you were going (to and from)?
		from home and back home
		(c) During which years did you use the way?
		1997 - 2013
		(d) How many times a year? Please be as precise as you can. Was it seasonal? (If different use at different periods, please give approximate dates of various use.)
		(e) By what means (i.e. foot, horse, pedal cycle, cart, motor cycle, motor vehicle) foot + pedal cycle
)		(f) Is the way, or was it, a short cut for you? If so why?
	4.	(a) When using the path where did you live? If different places for different periods please give dates – in years.
	,	(b) If you had a harry
	4.	(b) If you rode a horse (i) where did you stable/keep it and ride it from? Please give dates in years.
	9	(ii) At what time of the day was it your custom to ride? Please be as precise as possible.
)		
	5.	If you were riding, did you ever use the way with the hunt?
	6.	(a) When using it, did you believe you had a right to do so?
		(b) What made you think you had a right? Significated as a foodpath and bridle way lots of people using it
	7.	Have you ever been given permission (whether or not you actually asked for it) to use the way? If so by whom and to do what?

01-13 WK 20f6



	su jynuy
8.	When you used it, was there always a clearly defined track or path which could be followed by a stranger?
	Yes
9.	Has the way always run over the same route? YES / NO
	If it has altered, give details and dates. Please mark any changes, which you experienced on the plan.
	- Approved on the plan.
10.	Did you keep to the noth eleimed arriver des facility.
10.	Did you keep to the path claimed or wander freely between start and finish?
	ų i
11.	To your knowledge have there ever been any gates or stiles on the way? If so where
	were they and when did you see them? Please mark them on the plan
	W.
10	
12.	If gates, were any ever locked? If so, say where and when, and by whom? Please mark them on the plan.
13.	Do you remember any direction or finger posts on or near the way? If so, where and when and what did they say? Please mark them on the plan.
	M o
14.	Do you remember any other notices or signs on or near the way? If so what did they
	say: where and when did you see them?
	Please mark the plan to show location of any signs. Signs Jood path and bridleway has always been then
	0 0
15	If you have ever been an owner or tenant of land crossed by the way or a worker for him or her, please give names and dates. If not, write "NO".
	Vo
16	If you were a tenant or employee, did you receive any instructions as to the use of the
	way by the public? If so, what were they?
17.	If you were an owner or tenant, did you recognise that the way was a public right of
	way?

01-13 WK 30A6



18.	Was a close relative of yours (e.g. spouse or parent) working for a tenant or landowner fronting the way?
	ND
19.	Did you ever encounter any obstructions not already described (in 12 above)?
20.	Have you ever been stopped or turned back or do you know if this has happened to anyone else?
If so,	please say, how, where and when this was, and by whom.
	No .
21.	Have you seen other people using the way in the same manner as yourself? Where they your companions? If so, how many were there and when was it? Please give what details you can. My spouse there are the same was it? which he same was a spouse that the same was a seen th
22.	If you were riding or walking have you ever seen anyone driving motor or horse drawn vehicles? If so, what did you see and how often?
	N o
23.	If you ever did so, when did you last drive, or were a passenger in, a vehicle that went through the way? What type of vehicle was it?
	•
24.	Did you recognise any people using the way as being owners or tenants of land next to the way? If so, who? No next seem the people who live next to it
	Freignised and drivays be never a well
25.	If you have ceased using the way, please say why.
1	by obstructions found it, almost impossible, Il muddy slipper, cycling impossible Now.
	01-13 WK 40
	1001 7 110 -1 00



26.	If you wish to give any further particulars	s, please do so here, or continue on	а
	separate sheet.		

Improved approximately 4 years ago widened and well maintained. Almost everywath, cycle tour from and to my home is over this way.

Because of the obstanctions the track has become like a clead end.

My spowse would even use this way almost dayly, some times even twice.

- 27. Did someone write down your answers on this form for you? If so, please give his/her name and address..
- 28. **IMPORTANT!** Strike out words to answer this.

I am/ am not willing to attend a hearing or public inquiry to stand by what I have written and to answer questions there if this should be necessary

SECTION C: IMPORTANT DECLARATION

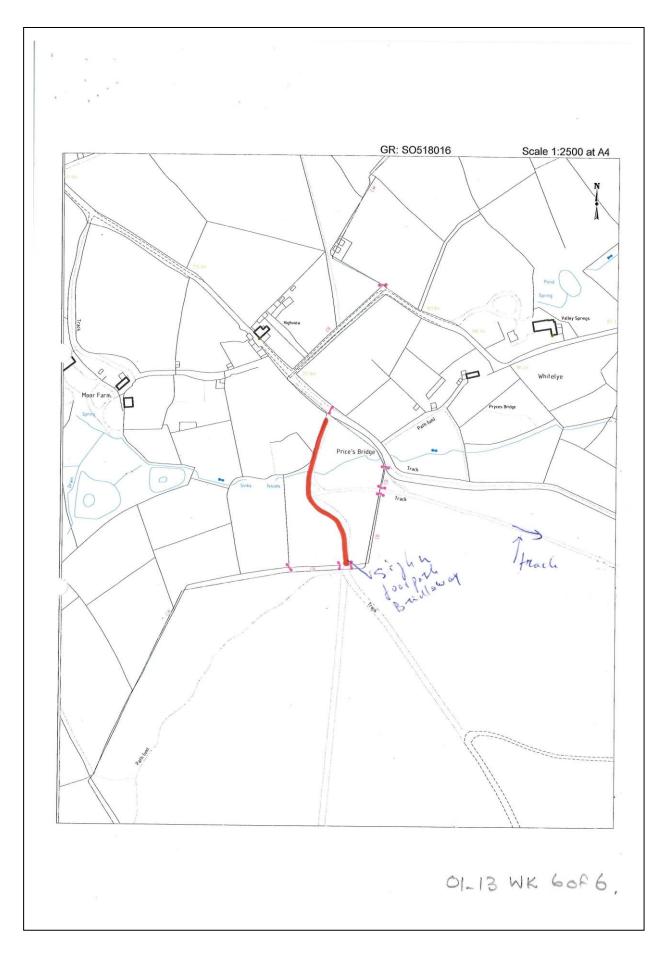
Please note: As this form is supporting evidence to a modification application it will become a public document when submitted to the Council and will be open to the public, including the owners of the way.

I hereby certify that to the best of my knowledge and belief the facts that I have stated are true

Signed: .

Date: 14-11-2013

OL13 WK 5 of 6



01_13MOD_PB: User Evidence Form - WK (5) (pg 6 of 6) Appendix 6.8.6







PUBLIC RIGHTS OF WAY EVIDENCE FORM

The following questions should be answered as fully as possible and the form returned to the Corporate Director – Environment, FAO Public Rights of Way Definitive Map Officer, Monmouthshire County Council, County Hall, Cwmbran, NP44 2XH, together with a plan showing the alleged public path clearly marked.

IMPORTANT

If your use of the way is especially relevant to the claim an Officer from Monmouthshire County Council will contact you in order to take a more detailed statement from you.		
WARNING		
Please take the time to answer the questions carefully and in full. If it becomes apparent that a witness has kept back any information, the value of that witness's evidence may be questioned. This may cause the witness's case to fail. Incomplete evidence can result in the holding of unnecessary public inquiries and the waste of your public money.		
SECTION A: GENERAL		
1. Full Name: Address:		
Tel No:		
Date of Birth:occupation:		
•		
SECTION B: DETAILS OF THE ROUTE		
2 DESCRIBE ROUTE OF WAY:		
From <u>C 51-4</u>		
To factpath 381/122, 1112 14.		
I believe status of route is (* please delete where appropriate)*Footpath *Bridleway! *Byway open to all traffic! *Restricted Byway As shown on the attached plan marked in red between the Points		
PLEASE BE AS PRECISE AS POSSIBLE		
3. Have you used the above way? If you have used only part of the way, would you mark the part which you used on the plan. (a) For what purpose? (e.g. pleasure, to school/work) Walking the dogs, Cycling		

OIL 13 LKVL 1 Of 6



1	monnouthshire
	(b) Where you were going (to and from)? From Home and back home
	(c) During which years did you use the way?
	(d) How many times a year? Please be as precise as you can. Was it seasonal? (If different use at different periods, please give approximate dates of various use.) 5 times at week 1997 - 2005 about 4 month a year 2005 - 2013 the whole year (e) By what means (i.e. foot, horse, pedal cycle, cart, motor cycle, motor vehicle) foot
)	(f) Is the way, or was it, a short cut for you? If so why?
	(a) When using the path where did you live? If different places for different periods please give dates – in years.
*	4. (b) If you rode a horse (i) where did you stable/keep it and ride it from? Please give dates in years.
	(ii) At what time of the day was it your custom to ride? Please be as precise as possible.
	5. If you were riding, did you ever use the way with the hunt?
	6. (a) When using it, did you believe you had a right to do so?
	(b) What made you think you had a right? There where signs as footpath and bridleway Rots of people using it
	7. Have you ever been given permission (whether or not you actually asked for it) to use the way? If so by whom and to do what?
	NO it was public footpath

OI_13 LKVL 20F6



8.	When you used it, was there always a clearly defined track or path which could be followed by a stranger?
	Definately
9.	Has the way always run over the same route? YES/NO If it has altered, give details and dates. Please mark any changes, which you experienced on the plan.
10.	Did you keep to the path claimed or wander freely between start and finish?
11.	To your knowledge have there ever been any gates or stiles on the way? If so where were they and when did you see them? Please mark them on the plan
12.	If gates, were any ever locked? If so, say where and when, and by whom? Please mark them on the plan.
13.	Do you remember any direction or finger posts on or near the way? If so, where and when and what did they say? Please mark them on the plan. Yes, Signs foodspath and bride way always been the
14	Do you remember any other notices or signs on or near the way? If so what did they say? Where and when did you see them? Please mark the plan to show location of any signs.
15	If you have ever been an owner or tenant of land crossed by the way or a worker for
	him or her, please give names and dates. If not, write "NO".
16	If you were a tenant or employee, did you receive any instructions as to the use of the way by the public? If so, what were they?
	If you were an owner or tenant, did you recognise that the way was a public right of way?
17.	,



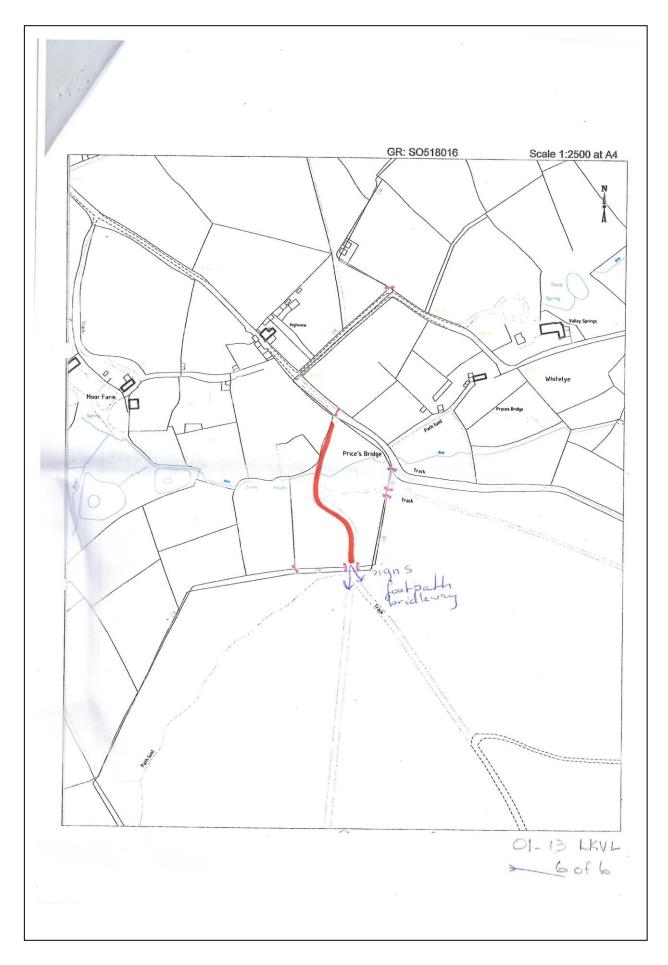
	sir fymry
18.	Was a close relative of yours (e.g. spouse or parent) working for a tenant or landowner fronting the way?
	*
19.	Did you ever encounter any obstructions not already described (in 12 above)?
	No
20.	Have you ever been stopped or turned back or do you know if this has happened to anyone else?
if so,	please say, how, where and when this was, and by whom.
	. 1 .
	No
21.	Have you seen other people using the way in the same manner as yourself? Where they your companions? If so, how many were there and when was it? Please give
	what details you can. Pamily- Neighbores Priends -
	my mesperior of
	har blens about the times a lively
	what details you can. My husband - family - neighbors, friends - Ramblers about 4 times a week.
22.	If you were riding or walking have you ever seen anyone driving motor or horse drawn vehicles? If so, what did you see and how often?
	If you were riding or walking have you ever seen anyone driving motor or horse
	If you were riding or walking have you ever seen anyone driving motor or horse drawn vehicles? If so, what did you see and how often? weral times people where kiding horses
Se	If you were riding or walking have you ever seen anyone driving motor or horse drawn vehicles? If so, what did you see and how often? We want times people where kiding horses If you ever did so, when did you last drive, or were a passenger in, a vehicle that went through the way? What type of vehicle was it?
Se	If you were riding or walking have you ever seen anyone driving motor or horse drawn vehicles? If so, what did you see and how often? We were tiding or walking have you ever seen anyone driving motor or horse drawn vehicles? If so, what did you see and how often? We were tiding or walking have you ever seen anyone driving motor or horse drawn vehicles? If so, what did you see and how often? If you ever did so, when did you last drive, or were a passenger in, a vehicle that went
Se	If you were riding or walking have you ever seen anyone driving motor or horse drawn vehicles? If so, what did you see and how often? We want times people where kiding horses If you ever did so, when did you last drive, or were a passenger in, a vehicle that went through the way? What type of vehicle was it?
Se	If you were riding or walking have you ever seen anyone driving motor or horse drawn vehicles? If so, what did you see and how often? We all times people where kiding horses If you ever did so, when did you last drive, or were a passenger in, a vehicle that went through the way? What type of vehicle was it?
23.	If you were riding or walking have you ever seen anyone driving motor or horse drawn vehicles? If so, what did you see and how often? We want times people where kiding horses If you ever did so, when did you last drive, or were a passenger in, a vehicle that went through the way? What type of vehicle was it?
23.	If you were riding or walking have you ever seen anyone driving motor or horse drawn vehicles? If so, what did you see and how often? Weral times people where kiding horses If you ever did so, when did you last drive, or were a passenger in, a vehicle that went through the way? What type of vehicle was it? Did you recognise any people using the way as being owners or tenants of land next
23.	If you were riding or walking have you ever seen anyone driving motor or horse drawn vehicles? If so, what did you see and how often? Weral times people where kiding horses If you ever did so, when did you last drive, or were a passenger in, a vehicle that went through the way? What type of vehicle was it? Did you recognise any people using the way as being owners or tenants of land next
23.	If you were riding or walking have you ever seen anyone driving motor or horse drawn vehicles? If so, what did you see and how often? We all times peaple where kiding houses If you ever did so, when did you last drive, or were a passenger in, a vehicle that went through the way? What type of vehicle was it? Never Did you recognise any people using the way as being owners or tenants of land next to the way? If so, who?
23.	If you were riding or walking have you ever seen anyone driving motor or horse drawn vehicles? If so, what did you see and how often? We all times people where kiding whoses If you ever did so, when did you last drive, or were a passenger in, a vehicle that went through the way? What type of vehicle was it? Did you recognise any people using the way as being owners or tenants of land next to the way? If so, who? If you have ceased using the way, please say why.
23.	If you were riding or walking have you ever seen anyone driving motor or horse drawn vehicles? If so, what did you see and how often? We all times peaple where kiding houses If you ever did so, when did you last drive, or were a passenger in, a vehicle that went through the way? What type of vehicle was it? Never Did you recognise any people using the way as being owners or tenants of land next to the way? If so, who?
23.	If you were riding or walking have you ever seen anyone driving motor or horse drawn vehicles? If so, what did you see and how often? We all times people where kiding whoses If you ever did so, when did you last drive, or were a passenger in, a vehicle that went through the way? What type of vehicle was it? Did you recognise any people using the way as being owners or tenants of land next to the way? If so, who? If you have ceased using the way, please say why.
23.	If you were riding or walking have you ever seen anyone driving motor or horse drawn vehicles? If so, what did you see and how often? We all times people where kiding haves. If you ever did so, when did you last drive, or were a passenger in, a vehicle that went through the way? What type of vehicle was it? Did you recognise any people using the way as being owners or tenants of land next to the way? If so, who? If you have ceased using the way, please say why.



	monnoutshire			
26.	If you wish to give any further particulars, please do so here, or continue on a separate sheet.			
	· ·			
	8			
Total I				
12				
27.	Did someone write down your answers on this form for you? If so, please give his/her name and address			
28.	IMPORTANT! Strike out words to answer this.			
	am not willing to attend a hearing or public inquiry to stand by what I have n and to answer questions there if this should be necessary			
SEC	TION C: IMPORTANT DECLARATION			
Pleas becor	te note: As this form is supporting evidence to a modification application it will me a public document when submitted to the Council and will be open to the c, including the owners of the way.			
	by certify that to the best of my knowledge and belief the facts that I have drawn are true			

OLIB LKVL 50F6

Signed:



01_13MOD_PB: User Evidence Form - LKVL (6) (pg 6 of 6) Appendix 6.9.6

Summary and comments Mrs M Simpson

- 1.1. Mrs M. Simpson [11], wife to Mr J Simpson (14), reports frequently walking for pleasure and being a passenger in her husband's vehicle driving along all the Routes marked yellow and red on her plan attached (Appendix 6.10.7). She reports using all these routes for a period from 1965 to 2013. Although this covers 48 years, only 20 years are relevant for the 1977 to 1997 period.
 - (i) During this period she has lived in the area and always believed that she had a right to use all the Routes. She reports that from 1965 and more regularly since 1981 she walked from home in all directions for relaxation, visiting friends and also with visitors for pleasure.
 - (ii) She further describes the way as a defined track that has always run over the same route and that she has kept to this track that has to her knowledge never had gates, locked gates or stiles across it.
 - (iii) She recalls there always being several fingerpost signs but does not recall exactly what they said.
 - (iv) An interview was conducted and she has marked on a map provided the locations of fingerposts and where she encountered 20 Ramblers (Appendix 6.10.9).
 - (v) Since 1981 she has seen the Routes being used by family members, local residents, others and on one occasion she recalls 20 ramblers. Mrs Simpson reports that her husband and sons have driven this route. The local vintage tractor club used to come through annually and also the Forestry Commission contractors have also driven the Route.
 - (vi) She remembers that her husband or another family member have occasionally moved rocks, fallen trees or branches to the side of the Route so that they may pass.
 - (vii) She further states that when they bought a local property in 1981 the vendor Mr Walter Saunders told them that they could take a vehicle from the property through the forest and come out at Mount View (now Highview) as he had always done and gone back by returning into the woods, continuing through Whitelye Farm, then to Whitestone, then to Cleddon and Maryland.
 - (viii) Mrs Simpson reports that her husband had travelled this route driving a tractor. However, the Routes has recently been blocked off and is now obstructed.

Comments

(ix) The use of the Routes by the Vintage Tractor Club and the contractors for the Forestry Commission was private. This type of use does not support public vehicular rights.

01_13MOD_PB: Summary & comments User Evidence Form MS (11) Appendix 6.10

- (x) Mrs M Simpson confirms that Mr W. Saunders was in his mid-70's when he sold his property to them in 1981. She presumes that he has now passed away. Therefore, it is not possible to obtain a statement from him. She reiterates that "He [Mr Saunders] passed on the information as someone who had used the Route and believed it to be a public vehicular way without the need for any permission" and is unable to confirm if he is related to Mr B Saunders, another respondent.
- (xi) The evidence submitted by Mrs M Simpson is based her own use of the Route either: walking; being a passenger; driving a vehicle; her observation of direction signs; other walkers (20 ramblers) and vehicular users.
- (xii) Mrs M Simpson's reporting of vehicular use and other vehicular events and users, although interesting, can now (due to the NERC Act 2006) no longer be used to establish public vehicular rights. Therefore, this evidence supports only public footpath rights.



1 7 DEC 2013

PUBLIC RIGHTS OF WAY EVIDENCE FORM

The following questions should be answered as fully as possible and the form returned to the Corporate Director - Environment, FAO Public Rights of Way Definitive Map Officer, Monmouthshire County Council, County Hall, Cwmbran, NP44 2XH, together with a plan showing the alleged public path clearly marked.

IMPORTANT

If your use of the way is especially relevant to the claim an Officer from Monmouthshire County Council will contact you in order to take a more detailed statement from you.

WARNING

Please take the time to answer the questions carefully and in full. If it becomes apparent that a witness has kept back any information, the value of that witness's evidence may be questioned. This may cause the witness's case to fail. Incomplete evidence can result in the holding of unnecessary public inquiries and the waste of your public money.

S	Е	C.	Т	IC)	V	Δ-	GE	N	IERA	ī
_	Bione	-			"	ч	M .	GE	ľ	IERA	

1.	Full Name:
1.	Full Name

Address:

Tel No:

Date of Birth

2 DESCRIBE ROUTE OF WAY:

SECTION B: DETAILS OF THE ROUTE

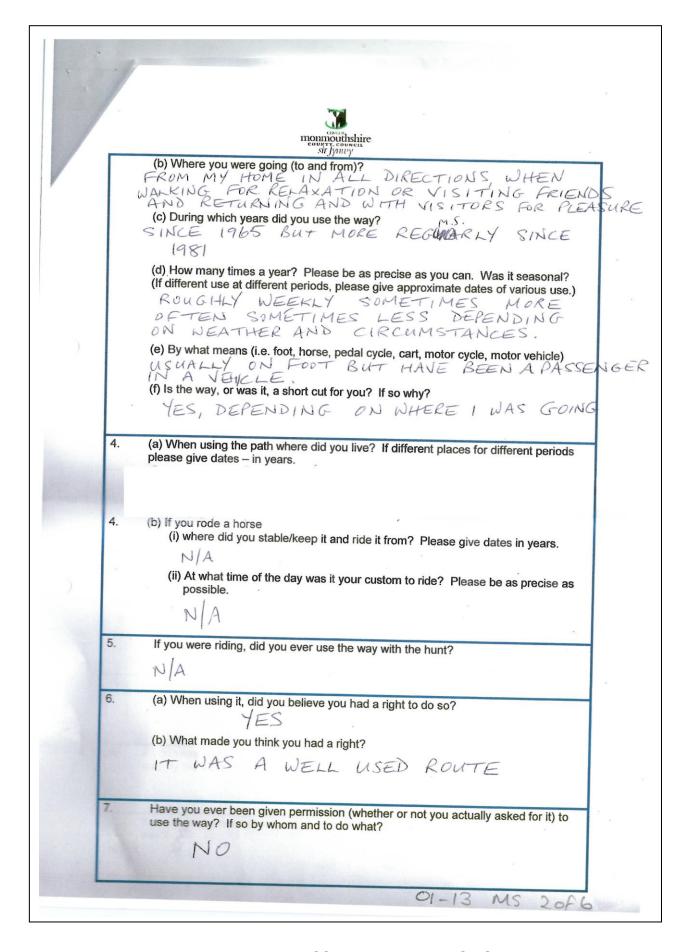
From C 51-4
To factpath 381/122 1112 14
To <u>footpath</u> 381/122 111 114 These routes marked by clerk to T.C. C. Slease I believe status of route is (* please delete where appropriate)*Footpath/*Bridleway/*Byway open to
As shown on the attached plan marked in red between the Points

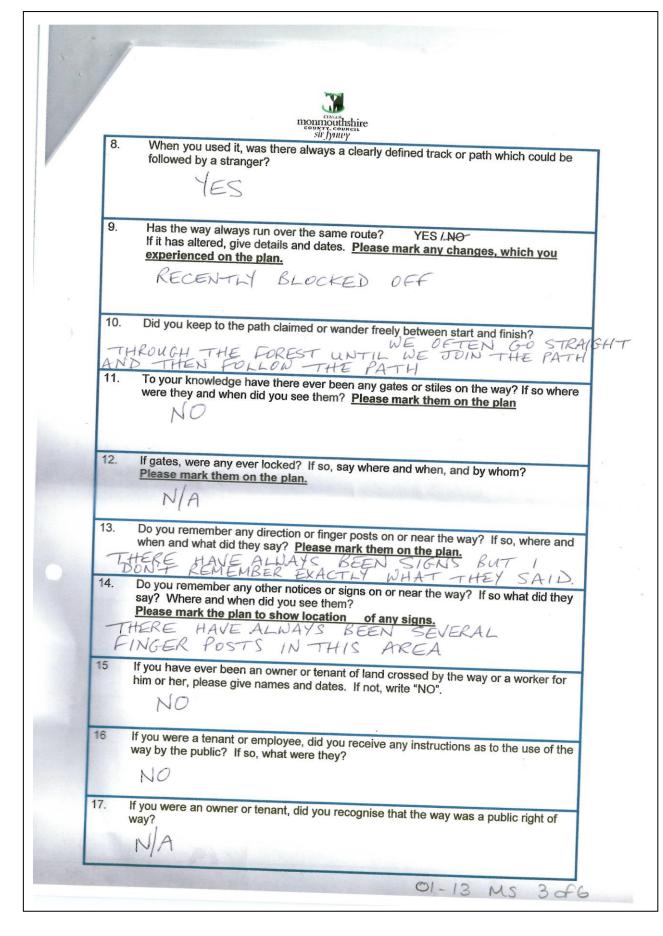
PLEASE BE AS PRECISE AS POSSIBLE

3.	Have you used the above way?	
	If you have used only not of the	YES LNO
	If you have used only part of the way, would	d you mark the part which you used on the
	(a) For what purpose? (a.g. placeurs to	

se? (e.g. pleasure, to school/work) PLEASURE

01-13 MS







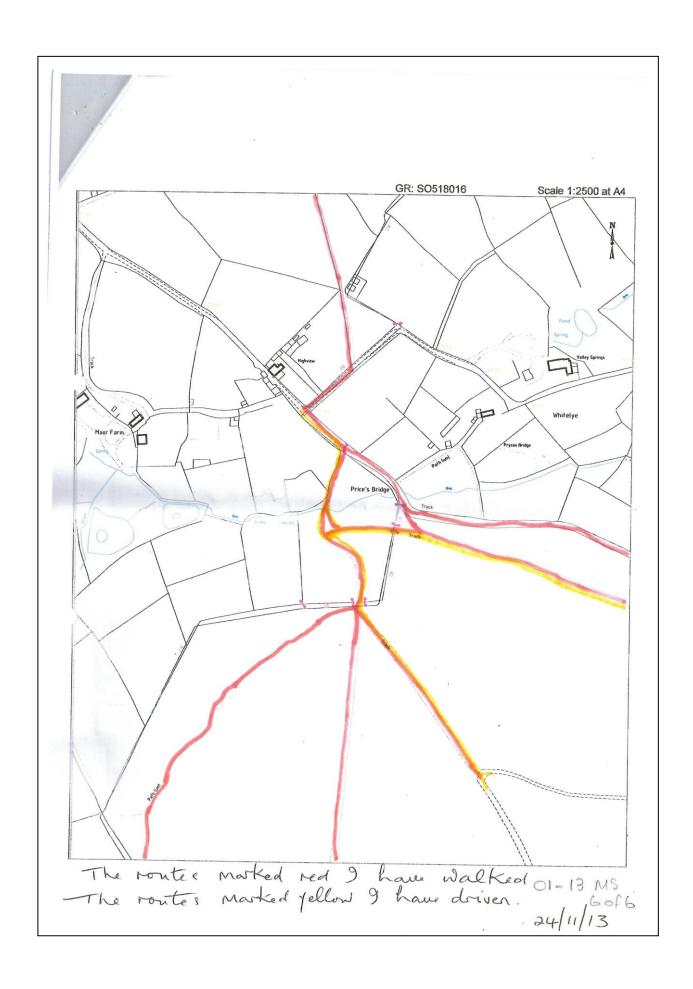
0	Su jymey
18.	Was a close relative of yours (e.g. spouse or parent) working for a tenant or landowner fronting the way?
	110
	NO
19.	Did you ever encounter any obstructions not already described (in 12 above)?
10.	OCCASIONALLY ROCKS OR A FALLEN
-	- REE OR BRANCHES WHICH MY HUGBAND
OR	A FAMILY MEMBER ALWAYS MOVED TO THE SIDE SO THAT WE COULD PASS.
20.	Have you ever been stopped or turned back or do you know if this has happened to
	anyone else?
f so,	please say, how, where and when this was, and by whom.
21.	Have you seen other people using the way in the same manner as yourself? Where they your companions? If so, how many were there and when was it? Please give
	what details you can, a col
1	LES, FAMILY MEMBERS, LOCAL RESIDENTS IND OTHERS I DIDN'T RECOGNISE ON ONE
1	AND OTHERS I DIDN'T RECOGNISE. ON UNE
2.	If you were riding or walking have you ever seen anyone driving motor or horse
Ro	WIE AND THE LOCAL VINTAGE TRACTOR
HU	Grawn venicles? It so, what did you see and how offen? HES, MY HUSBAND AND SONS HAVE DRIVEN THE LOCAL VINTAGE TRACTORS BUSED TO COME THROUGH ANNUALLY, FORES OMNUSSION CONTRACTORS HAVE ALSO DRIVEN IT.
1	through the way? What type of vehicle was it? WAS A PASSENGER IN MY HUSBANDS LAND VER DISCOVERY IN SPRING/EARLY SUMMER 2013
RO	VER DISCOVERY IN SPRING/EARLY SUMMER OUT
4.	Did you recognise any people using the way as being owners or tenants of land next
	to the way? If so, who?
	FORESTRY COMMISSION WORKERS.
5.	If you have ceased using the way, please say why.
	NOW OBSTRUCTED

01-13 MS 4 OF 6



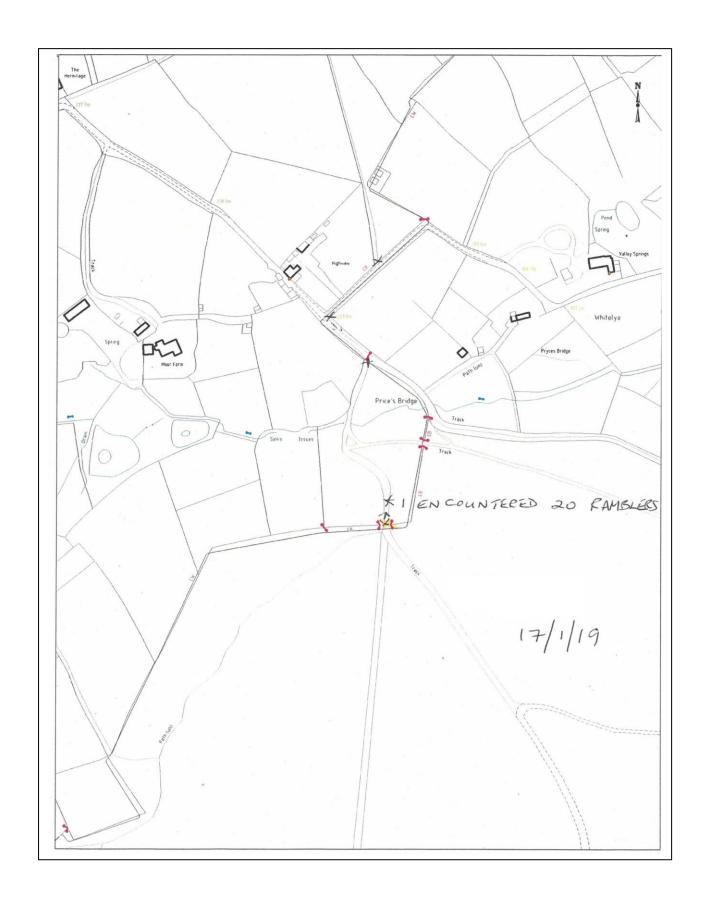
COURTY, COUNCIL. SIY JYHUY
 If you wish to give any further particulars, please do so here, or continue on a separate sheet.
When we Gonght
in 1981 the vendor told us that we were able to take though a relicle
told us that we were able to take
a rehicle
the forest and come out at as he had
and an track into the
always done and go back into the words and continue through Whitelye
to Cleddon and Mayland.
on to Cleddon and Mayland. My husband has travelled this
route driving a tractor.
27. Did someone write down your answers on this form for you? If so, please give his/her name and address
28. IMPORTANT! Strike out words to answer this.
l am/ am-not willing to attend a hearing or public inquiry to stand by what I have written and to answer questions there if this should be necessary
SECTION C: IMPORTANT DECLARATION
Please note: As this form is supporting evidence to a modification application it will become a public document when submitted to the Council and will be open to the public, including the owners of the way.
I hereby certify that to the best of my knowledge and belief the facts that I have stated are true
Signed: Date: 24/11/13

01-13 MS 50f6



01_13MOD_PB: User Evidence Form - MS (11) (pg 6 of 6) Appendix 6.10.7

Please confirm that	this is your name and address.
18	
INTERVIEW QUES Thank you for mark	TIONS CONDUCTED ON THE 201 ing a blank map showing all the routes you have used walking and in a vehicle.
In reply to questions	s 13 & 14 you speak about signage. Can you recall the location of these signs even if at they said?
	nem on the plan. — Marked on Plan er posts can you describe them?
	said to "prices bridge". There were a fingerposts
close too	gether in the location shown on the plan.
The post	is were wooden and they rotted off.
	1997 is being researched. You report that you have lived in the area from 1965. What do the routes during this time period?
There w	ere no signs on the routes saying the ways
were no	t public or indicating that they should not be
used.	
	one occasion you remember seeing 20 ramblers. This is a significant number of people to recall your location at that time?
Marked	on plan.
-	walking do you recall any other types of users that you may have encountered?
Motorbik	es used the route regularly. Cyclists
wan o	a house-good and housed the
	n horse and court pony and trap.
hereby certify that nere are true.	to the best of my knowledge and belief the replies to the above questions that are recorded
Sign	Counter Officer 1: Sign
Print name:	SON AMANDA MUSSELL REROWLE



01_13MOD_PB: INTERVIEW QUESTION SHEETS: 2019 - MS (11) Appendix 6.10.9